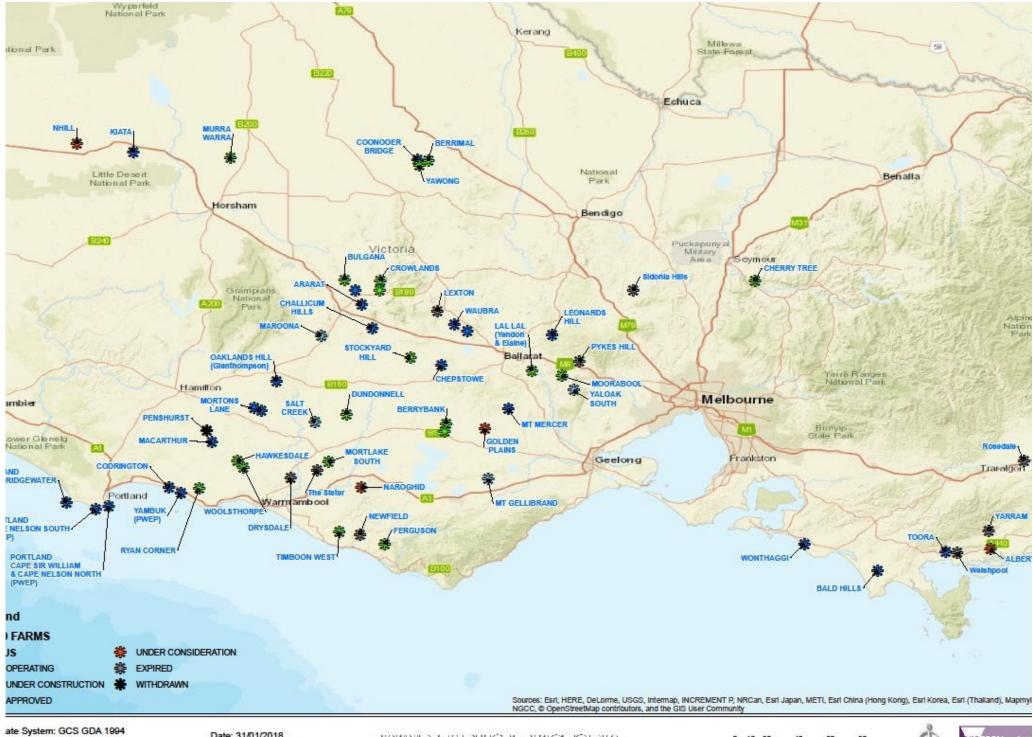
## A strategic approach to supporting wind farm development in Victoria

Jack Krohn, Senior Impact Assessor



Environment, Land, Water and Planning



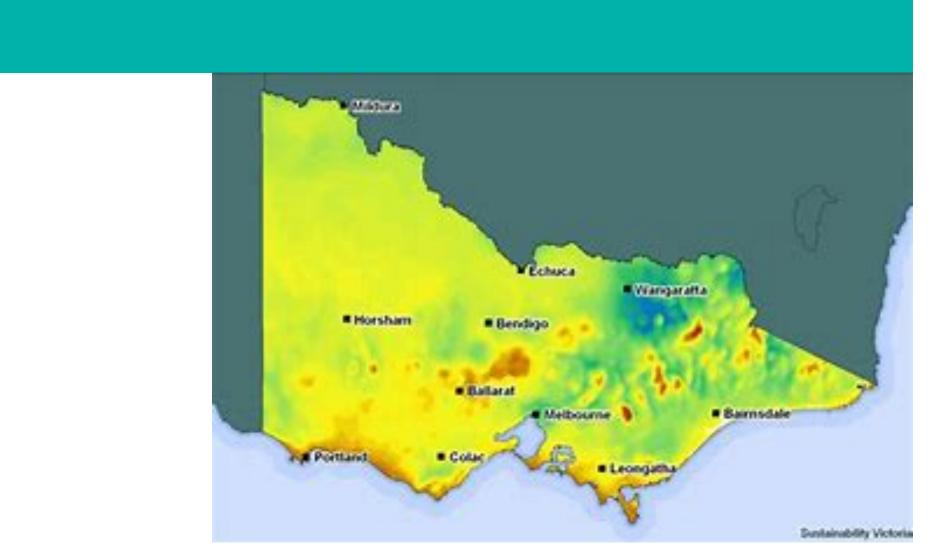
ate System: GCS GDA 19 GDA 1994 legree

Date: 31/01/2018 MAP PREPARED BY: DELWP (PLANNING)

WIND FARMS IN VICTORIA

0 10 20 40 60 80

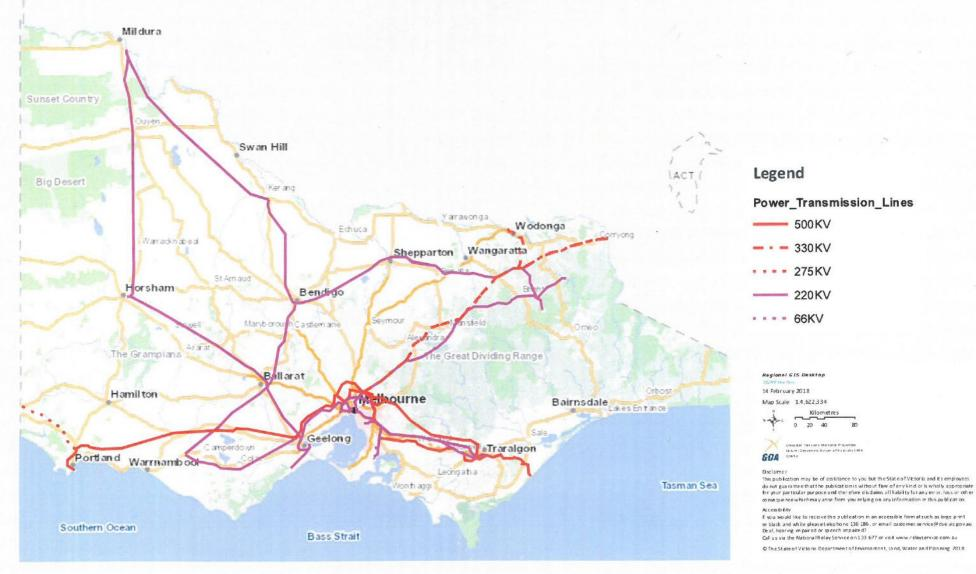




## Victorian Wind Atlas, 2003

## **RENEWABLE ENERGY PROJECTS**

## Data Display





Decument Name : daf 322 342 b4 b4 472 aa 9272 c1d1 fbb cf50 mxd Document Path: C:\Users\ARCGIS\*1\AppData\Local\Temp\daf32 23 42b 4b 4472 aa 9272 c1d1 fbb cf50.mxd User ID: arcgisserver





